**International Journal of Research in Social Sciences Vol. 8 Issue 10, October 2018,** ISSN: 2249-2496 Impact Factor: 7.081

Journal Homepage: http://www.ijmra.us, Email: editorijmie@gmail.com

Double-Blind Peer Reviewed Refereed Open Access International Journal - Included in the International Serial Directories Indexed & Listed at: Ulrich's Periodicals Directory ©, U.S.A., Open J-Gage as well as in Cabell's Directories of Publishing Opportunities, U.S.A

# 2 <u>MINERALIZATION CONTROL EFFECT OF</u> 3 <u>GEOCHEMICAL TECTONIC MACROSCOPIC FRAME OF</u> 4 <u>CHINA</u>

## <sup>5</sup> Jin-zhong Gong<sup>\*</sup>

1

6 Abstract: Due to the close relationship between rock geophysics and geochemistry, the geochemical distribution of stream sediments in China is closely related to the tectonic 7 framework. Based on the transitional zones of macro element change, we can outline the 8 9 geochemical tectonic framework of China, and draw the four horizontal, three vertical and one shield, and basically correspond to the geophysical tectonic framework. Four horizontal is: the 10 variation line of Si-K-Na-Mg content in the Tianshan-Yinshan-Yanshan, K-Na content in the 11 12 Kunlun mountain -Qinling -Dabie mountain, Si-K-Na content in the Gangdise -Nangqingtanggula, Al-K-Ca-Mg content in Nanling. Three vertical is: the variation line of Al-Fe 13 content in Zhang Guangcai ridge - Qianshan, Greater Hinggan Si-Ca-K-Na- Taihang mountains 14 Ca-Mg - Wuling mountain Ca-Mg content, Helan mountain - Minshan Ca content. One shield 15 area is Yunnan - Guizhou plateau - Emeishan basalt rock area Al-Fe-Ti-Mn and the basic element 16 enrichment region. One Knife is: Nanling -Wuyi mountain Jurassic magmatic rock acid element 17 enrichment zone. In mainland China, the macroscopic elemental division line divides 13 18 19 geochemical blocks with significant abundance characteristic. The tectonic framework controls the significant chemical abundance of rock and thus restricts the mineralization characteristics. 20 21 Their final result is that the metallogenic concentration zones of different tectonic frameworks are also different. Its basic law is east-west differences, basin ridge differentiation, banded 22 23 structure, elemental spatial zonation. That the linear tectonic belt is orogeny, magmatic activity

#### <sup>\*</sup> Hebei Institute of Geophysical Exploration, Langfang 065000 China

frequent areas, becoming the concentrated areas of the distribution of polymetallic deposits, the stable triangle areas is conducive to the accumulation of oil and gas resources.

Key words Tectonic geochemistry; Geotectonic framework; Geochemical blocks,
Mineralization control effect; China mainland

Fund project: China's Ministry of Land and Resources Evaluation of National Mineral Resources
 Potential Funds[2006]039-04~[2013]01-033-010

30

28

31 On the basis of the theory of plate tectonics and geosyncline-platform structure, according to detailed observations and comprehensive reflections on the characteristics of China's geological 32 and geophysical fields, Academician Liu Guangding of the Chinese Academy of Sciences 33 34 combines the global tectonic activity theory with the reality of China's geology, proposed the 35 block structure theory, which provides the basis for studying the tectonic problems and the 36 comprehensive geological and geophysical interpretation. The theory of block tectonics comes China the evolution of land and sea tectonics down to, as one demarcation, two front lines, three 37 transformation formats, four conversion faults, five screens evolution history. China's land and 38 39 sea tectonic framework is summarized as three horizontals and two verticals and two triangles. Three horizontals are three transverse distribution tectonic belts: A Tianshan - Yinshan - Yanshan, 40 B Kunlun - Qinling - Dabie mountain, C Nanling tectonic belt; Two vertical are D Greater 41 42 Hinggan - Taihang mountain - Wuling hill cascade zone, E Helan mountain - Longmenshan north 43 and south zone; Two triangles are: F Qaidam area surrounded by Aldjin-Qilian mountain, and G 44 Songpan - Ganzi area. North China, Yangzi and south China block are separated by three horizontal; The two vertical bands gives the Tethys domain, the Pacific Ocean and its transition 45 zone (*Liu et al.*, 1997; *Liu et al.*, 1998; *Liu et al.*, 2007). Zhang pointed out that in the three 46 47 horizontal, two vertical, two triangular with the vicinity of the band, is concentrated areas of 48 variety of metal deposits; In the stable area between binding zone, is the main target area of oil and gas exploration(Zhang, et. al., 2009; Zhang et. al., 2014). 49

50 Based on the latest geological, mineral and geochemical data, this paper has discussed the

- 51 mineralization control effect of the tectonic framework.
- 52

#### 53 **1. Geochemical response of the tectonic framework**

Rock physics and rock chemistry from different angles reflect the rock formation process or the existing state, there is a close relationship between the two (*Gong, et al.*, 2001). In space-time evolution, tectonic geochemistry can be unified interpretation combined with geodynamics, tectonic chronology (*Sun et al.*, 2002).

58

59 The sedimentation geochemistry of China's stream system shows a close response to the 60 geophysical tectonic framework, the different elemental manifestations are also different.

61

62 CaO and MgO, between A-B-D, it is the high background and positive anomalies, other areas 63 mainly with low background and negative anomalies; Na<sub>2</sub>O and Sr, in B goes north, it mainly to the high background and positive anomalies, B goes south to low background and negative 64 anomalies; In A goes north, B goes south, C goes east, P mainly with high background and 65 positive anomalies; Mn, B, Be, As, Bi, Ag, in the B, C goes south, mainly high background and 66 positive anomalies; Ti, Nb, Th, U, Zn, Pb, W, Sb, to B as the boundary, showing the south high 67 north low characteristics; In B goes north, Ba mainly high background and positive anomaly, B 68 69 goes south mainly the background and negative anomalies; Between the C-E, F mainly the high 70 background and positive anomalies; La, Li, Cd, in B goes north, mainly high background and positive anomalies, B goes south mainly low background and negative anomalies; Fe, V, Cr, Ni, 71 Co, Cu, between B-C, mainly high background and positive anomalies; Hg, in B goes south, E 72 73 goes east, mainly high background and positive anomalies; Mo, between A-D, B goes south, E 74 goes east, mainly high background and positive anomalies; Y, Zr in C goes south, mainly the high background and positive anomalies. 75

- 76
- 77 Based on the transition zone of macro element content change, we can outline the figure of

China's geochemical tectonic framework, which summed up the four horizontal, three vertical, a
shield a knife, and the geotectonic framework basically corresponding, but also has different.

Four horizontal is: the variation line of Si-K-Na-Mg content in the Tianshan-Yinshan-Yanshan,
K-Na content variation line in the Kunlun mountains-Qinling-Dabie mountain, Si-K-Na content
variation line in the Gangdise-Nangqing Tanggula, Al-K-Ca-Mg content variation line in
Nanling.

84

Three vertical is: the variation line of Al-Fe content in Zhangguangcai ridge - Qianshan, Greater Hinggan Si-Ca-K-Na- Taihang mountains Ca-Mg- Wuling mountain Ca-Mg content variation line, Helan mountain - Minshan Ca content variation line.

one shield is Yunnan - Guizhou plateau - Emeishan basalt rock area Al-Fe-Ti-Mn and the basic
elements enrichment region. A Knife is: Nanling Wuyi mountain Jurassic magmatic rock acid
element enrichment zone.

The general characteristics of the stream sediment geochemical field in China: North and south to K-Na content changes mainly, the east-west direction is mainly Ca-Mg content changes, the elemental enrichment characteristical contrasts strongly between the Yunnan-Guizhou plateau and the southeastern coastal.

95

#### 96 2. Geochemical block characteristics

Geochemical block theory is often used to study the relationship between the distribution of trace
elements and the deposit concentration zones (*Xie*, 1995; *Wang*,2000; *Xie et al.*, 2002).

Macro elements segmentation line will be the Chinese mainland divided into 13 abundant characteristic significant of geochemical blocks: Si in Gangdise, Nanling and Inner Mongolia plateau for high background distribution; Al east high west Low, Ca, Mg, Na north west high south east low; K north east high south west low; Fe, Ti, P, Mn in Yunnan and Guizhou, Changbai mountain is a strong high background, southeast coastal hills is intense low background. The geochemical distribution of stream sediments in China is the result of the collective effect of crustal evolution and superficial geological effects.

107 Table 1 Characteristic of Chinese Geochemical Blocks

Geochemica	Area/km <sup>2</sup>	Enrichment elements	Depleted elements
l blocks			
1 Jungar - Inner Mongolia - Greater	1656000	Si, Ca, Mg(W), K, Na, Fe(W), P(E,W) Mn(E,W), Ba, Sr,, V(W), Cu(W), Be(E), Mo, As	Al, Mg (E),Fe(E),P(C),Ti, Mn (C), F, B, Zr, Nb, V, Cr, Ni, Co, La, Y, Th, U, Zn, Cu(C,W), Li, Be, Sn, Sb, Bi, Hg
Hinggan			
2 Northeast plain	574560	K, Na, Ba, Sr, Zr	Mg,Fe,P,Ti,Mn,b,V,Cr,Ni,Co,Nb,La,Y, Th,U,Zn,Cu,Li,W,Sn,Mo,As,Sb,Bi,Hg ,Ag,Au
3 Wandashan - Changbai shan	216000	Al,Mg,Na,Fe,P,Ti,Mn,F,Ba,Sr,V,Cr,Ni,C o,Nb,la,Y,U,Zn,Cu,Li,Be,Sn,Mo,As,Hg, Ag	K, B, Sb, Au
4 Tarim - Alashan	1108800	Ca, Mg, Na, Ba, Sr	Si,Al,K,Fe,P,Ti,Mn,F,B,V,Cr,Ni,Co,N b,La,Y,Th,U,Zn,Cu,Li,Be,W,Sn,Mo,A s,Sb,Bi,Hg,Ag,Au
5 Ordos - Shanxi - Shan Gan plateau	518400	Ca, Mg	Ai,Al,K,Fe,Ti,P,Mn,V,Co,Nb,La,Y,U, Th,Zn,Cu,Li,Be,W,Sn,Mo,As,Bi,Hg,A g,
6 Yanshan - North China Plain - Shandong Hilly	806400	Ca, Mg, Na, P, F, B, V, Cr, Ni, Co, Cu Li, Sb, Au	U, Mo, As, Bi, Ag
7 Qinghai - Tibet plateau	1850400	Ca, Na, Li, As, Sb	Al,Mg,K,Fe,Ti,P,Mn,f,B,Ba,V,Cr,Ni,C o,Nb,La,Y,U,Th,Zn,Cu,Be,W,Sn,Mo,S b,Bi,Hg,Ag,Au
8 González - Nianqing Tangguilla	151200	Si,Al,Mg,K,Na,Fe,Ti,P,Mn,F,Ba,V,Cr,Ni ,Nb,La,Y,Th,Zn,Cu,Li,Be,Sn,Mo,As,Bi, Ag,Au	Ca, B, Sr, Co, U, W, Sb
9 Himalayas	302400	Ca, Na, P, B, Sr, Nb, La, Y, Th, Li, Be, Sn, As, Sb, Bi	Mg, K, Fe, Ti, Mn, Ba, V, Cr, Ni, Co, U, Cu, W, Mo, Hg, Ag, Au
10 Sichuan basin	604800	Fe	Si, P, Mn, F, Sr, Nb, Y, Th, Zn, Cu, Be, W, Mo, As, Sb, Bi
11 Yunnan-Gui zhou plateau	360000	Al, Mg, Fe, Ti, P, Mn, F, B, Zr, V, Cr, Ni, Co, Cu, Li, Be, Nb, La, Y, U, Th, Zn, Sb	Si, Ca, K, Na Ba, Sr, W
12 Yangtze river middle	252000	Al,Fe,Ti,B,Zr,V,Cr,Ni,Co,Nb,La,Y,U,Th ,Zn,Cu,Li,Be,W,Sn,As,Sb,Hg,Ag,Au	Ca, Mg, K, Na, P, Mn, F, Ba, Sr, Mo

- lower			
reaches			
plains			
13	950400	Si, Al, K, B, Zr, Y, Th, Zn, Li, Be, W,	Al, Ca, Mg, Na, Fe, P, Mn, F, Ba, Sr,
Guangdong		Sn, Mo, As, Sb, Bi, Hg, Ag, Au	V, Cr, Ni, Co, Nb, La, U, Cu
and Guangxi			
- Zhejiang			
and Fujian			
hills			

In addition, by using the characteristics of trace element content changes, we can delineate thenorth-west linear and circular structures of the next level (Figure 1).

**3.** The relationship between the distribution of polymetallic deposits and the tectonic lattice

112 Residual gravity anomaly reflects shallow crustal density and thickness of rocks and hence

113 provides rich information for metallogenic research and exploration forecast (*Huang et al.*, 2002;

### 114 <u>*Tu et al.*</u>, 2006</u>).

According to the information of eastern Hebei, we can find that there is a good spatial distribution relationship between structural magmatic rock belts, gravity step belts, elemental aggregation belts, and polymetallic ore concentrate areas (Figure 2).

From the spatial distribution relationship, China's tectonic framework the control of mineralization is very obvious. Due to mineralization and process differences, for different minerals, its manifestations are also different (Figure 3).

From the distribution map of 13 metal element deposits in China, we can find the following characteristics.

(1) East-West differences: The distribution density of deposits is significantly higher in the eastern region than in the west. This is due to the fact that the neotectonic movement resulted in the strong uplift of the Qinghai-Tibet Plateau, the climate was dry and cold, the ice and snow deserts cover a wide range, the population was sparse, and the degree of work was generally low.

127 (2) Basin ridge differentiation: There are no metal deposits in the main large faulted basin, but
128 it is most important distribution area of oil and natural gas.

129 (3) Banded structure: The spatial distribution of metal deposits is very uneven. Among them,

the seabed rift zone, fault folds, plate suture zone and tectono-magmatic rock belt are densely distributed, showing the northeast, northwest and north-south directions. The intersections of the tectonic belts in different directions can form ore deposit clusters, such as the southern and northern margins of the North China Block, South China, and Kangdian district.

(4) Elemental spatial zonation: Controlled by elemental geochemistry, the types of wall rocks 134 and magmatic rocks, the temporal and spatial distribution of the deposits has a tendency of 135 136 zonality. Among the blocks with more tectonic activity periods, the metallogenic metal element 137 combinations are more complex and diversified. The ancient base is mainly composed of iron, chromium, nickel, cobalt, vanadium, titanium, gold. The young orogenic belt on the southeast 138 coast is dominated by lead, zinc, tungsten, tin and molybdenum. The plate suture zone is mainly 139 140 copper and gold, and the young Yangtze platform is dominated by antimony and mercury. Silver 141 is a cut-through element and all various plots are distributed. Yanshan and Qinling obviously 142 enriched molybdenum deposits.

The above distribution rules of the deposits fully reflect the control effect of the geotectonicframework..

146	Table 3 Mineralization	control effect of China	geotectonic framework
1.0			geoteetonie nume nome

Geotectonic framework	Length/km	Distribution of Mineralization Concentration
		Areas
A Tianshan - Yinshan - Yanshan	3480	Pb-Zn, Ag, Au, Cu, Mo, Sn, W, REE, Ni, V, Cr,
tectonic belt		Fe, coal
B Kunlun - Qinling - Dabie	3720	Hg,Sb,PbZn,Au,Cu,Mo,Sn,W,REE,Ni,Cr,Fe
mountain tectonic belt		
C Nanling tectonic belt	1800	Sb,Pb-Zn,Ag,Au,Cu,Mo,Sn,W,REE
D Greater Hinggan - Taihang -	3600	Hg,Pb-Zn,Ag,Au,Cu,Mo,Sn,W,REE,V,Fe, coal
Wuling mountain Tectonic belt		
E Helan mountain - Longmen	2160	Pb-Zn,Ag,Au,Cu,Ni,V

mountain tectonic belt		
F Qaidam Triangle	1200	Pb-Zn,Au,W, oil, gas
G Songpan - Ganzi triangle	1140	Pb-Zn,Au,Cu
Gangdise - Nyainqentanggula	1800	Pb-Zn, Ag, Au, Cu, Mo, Sn, Cr
orogenic belt		
Tanlu fault	2280	Pb-Zn, Ag, Au, Cu, Mo, REE, oil, gas,
		Diamond

This study of the relationship between block structure and mineralization is deeply analyzed, will to play an important role in finding oil and gas resources in China's deep prospecting and marine carbonate distribution.

151

152 Synopsis of the author

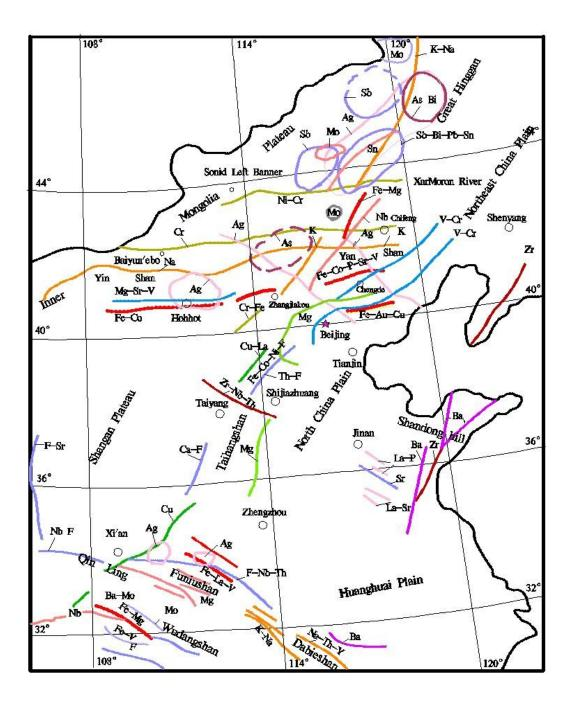
GONG Jin-Zhong (1962—), male, 1983 graduated from the China University of Geosciences
(Wuhan) geochemical exploration professional, now as a professor, 40 papers published
articles and published 4 books. Email: Gjz212@tom.com; 2548180918@qq.com

156

#### 157 **References**

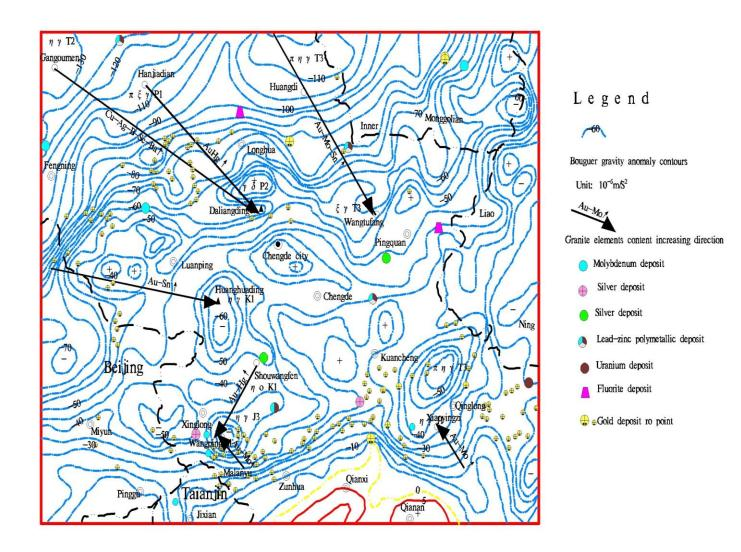
- Gong Jin-zhong, Dong Jie, Zhang Guochen et al.. 2001. The Preliminary Result of
   Correlation between Petrophysical and PetrochemicalData in Hebei Province [J].
   Geophysical and geochemical exploration, 25(5), p. e 355-358
- 161
- *Huang Zong-Li, Yan Jia-Yong.* 2011. Research on the Relationship between Residual
   Gravity Anomaly and Metal Mineral Distribution in China. Acta Geologica Sinica, 32 (6):
   p. e 652-658.
- 165
- *Liu Guangding, Hao Tianyou, Liu Yike*. 1997. China 's geotectonic macro frame and its relationship with mineral resources. scientific briefing, 42 (2) : p. e 113-118

169	• Liu Guang-ding, Hao Tian-qi. 1998. China's Geological Environment and Concealed
170	Deposits. Chinese Journal of Geophysics, 41 (2): p. e 182-188
171	
172	• Liu Guangding. 2007. The dynamic evolution of tectonic framework in China. Earth
173	Science Front, 14(03): p. e 39-46. doi:10.3321/j.issn:1005-2321.2007.03.003
174	
175	• Sun Yan, Zhu Wenbin, Guo Jichun, Liu Deliang, 2002. Prospects of Structural
176	Geochemistry. Advances in Natural Science, 12 (9): p. e 908-912
177	
178	• Tu Guang-hong, Jiang Wei-wei, Zhu Dong-ying. 2006. The relationships between the
179	characteristics of Northeast China residual gravity and magnetic anomalies and
180	geological tectonic & metallogenic belt. Progress in geophysics, 1 (3): p. e 746-755
181	
182	• Wang Xueqiu.2000.Giant deposits and large - scale ore deposits exploration geochemistry
183	[J]. Deposit geology, 19 (1): p. e 76-87
184	
185	• Xie Xue-Jin. 1995. Looking giant deposit with new ideas and new technology [J].
186	Scientific Chinese. 5: p. e 14-16.
187	
188	• Xie Xuejin, Liu Dawen, Xiang Yunchuan, Yan Guangsheng. 2002. Geochemical
189	block-Conceptual and methodological development [J]. China Geology, 29 (3): p. e
190	225-228
191	
192	• Zhang Xunhua, Meng Xiangjun, Han Bo. 2009. Block and block structure theory
193	[J].Marine geology and Quaternary geology, 10, 29 (5), p. e 59-64
194	
195	• Zhang Xun-hua, Guo Xing-wei. 2014. The geotectonic system of block structure theory.
196	Chinese Journal of Geophysics, 57 (12): p. e 3861-3868

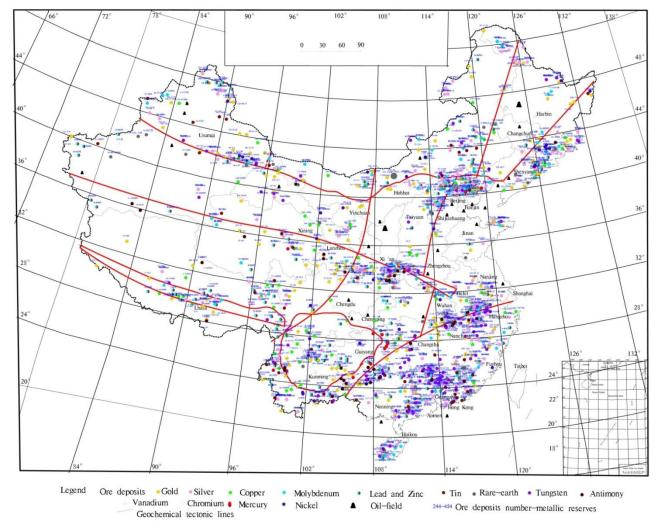


198 Figure1 Tectonic geochemical map of North China Landmass

- 200 The inellae is centerline of a series of beaded geochemical anomalies, and the annular area is a
- 201 planar geochemical anomaly range.



204 Figure 2Plate tectonics granite composition polarity and endogenic mineralization in east Hebei



211 Figure3 Geochemical tectonic zones mineralization control in China

